

GEOCHRONOMETRIA 46 (2019): 148–160 DOI 10.1515/geochr-2015-0119

-



Available online at https://content.sciendo.com/view/journals/geochr/geochr-overview.xml

TEMPORAL VARIATION OF PREHISTORIC HUMAN SETTLEMENT RECORDED IN THE OXBOW LAKE DEPOSITS OF SAN RIVER (SANDOMIERZ BASIN, SE POLAND)

PIOTR GĘBICA¹, ANNA MICHNO², MATEUSZ SOBUCKI², SYLWESTER CZOPEK¹, KATARZYNA TRYBAŁA-ZAWIŚLAK¹ and AGNIESZKA WACNIK³

¹Institute of Archaeology, University of Rzeszów, Moniuszki 10, 35-015 Rzeszów, Poland ²Institute of Geography and Spatial Organization, Jagiellonian University, Gronostajowa 7, 30-387 Kraków, Poland ³W. Szafer Institute of Botany, Polish Academy of Sciences, Lubicz 46, 31-512 Kraków

Received 2 May 2019

Accepted 13 November 2019

Abstract: This study presents the sedimentological and pollen analysis, and radiocarbon dating of the palaeochannel fill deposits situated on the wide alluvial ridge on which 131 archaeological sites were discovered. The analyzed territory covers the right bank of the San river valley (in the area of the Leszno profile) with an area of 72.5 km². Increase of fine-grain sand sediments, and the presence of redeposited fragments of clayey silts (soil aggregates) correlates well with the increase man's activity in the 2nd and the 1st half of the 1st millennia BC (the decline of the Mierzanowice culture, the Trzciniec culture, the Tarnobrzeg Lusatian culture) as well as in the 1st millennium AD (the Przeworsk culture and the early Medieval settlement) and with transformation of plant communities recorded in the palynological sequence. The layer of sediments at the depth of 85–69 cm with the highest proportion of the finest clay fraction may indicate the reduction of cultivation or abandonment of arable land (the pre-Roman (La Tène) period).

Keywords: palaeochannel fill sediments, archaeological sites, palynological indicators of human activity, radiocarbon dating, San river valley.

1. INTRODUCTION

As a result of interdisciplinary settlement studies devoted to the changes in the settlement and its environmental context in the basin of the Wisznia river (a rightbank tributary of the San river), interesting new insight has been gained which may prove useful for dating the intensity of prehistoric settlement. The existing, commonly used model of research procedures leads from field studies recording archaeological sites, through identification of distinguishable environmental preferences at-

Corresponding author: P. Gębica e-mail: piotrgebica@wp.pl

tributed to the particular stage of prehistory to an attempt at answering the question of the changes in the intensity of development of the area being studied. A weak point of this procedure is chronology. This is because dating of archaeological materials is carried out by matching the stylistic and technological features of the sources collected from the surface of the area with the sets of patterns that are considered as distinctive for the particular culture or period. Studies in settlement archaeology involve handling large data sets for which it is, however, almost impossible to utilise radiocarbon dating because of the nature of the artefacts discovered on the surface. Because of that each proposal of a new research method or procedure is worthy of the utmost attention. An example of such a proposal is certainly the investigation of the grain

ISSN 1897-1695 (online), 1733-8387 (print)

© 2019 P. Gebica et al. This work is licensed under the Creative Commons Attribution-NonCommercial-NoDerivatives 3.0 License.

size differentiation in the palaeochannel fill deposits in the Sandomierz Basin.

Palaeochannel fill deposits formed of mineral or organic materials accumulated in the abandoned or cut off channel. Preservation of deposits filling the palaeochannel is largely determined by the hydrological regime of the river. Accumulation of organic sediments is correlated with periods of reduced activity of fluvial processes while sequences of sandy-loamy sediments occurring in palaeochannels indicate periods of increased frequency and range of floods, and are associated with more humid climate phases (Starkel, 2014). A reduced supply of overbank sediments may also take place under conditions of rapid downcutting (deepening of the river channel) (Szumański, 1986) and also when the active riverbed is at a considerable distance from the oxbow lake (Kalicki et al., 1996). On the other hand, an increase in the delivery of mineral (suspension) material to the oxbow lake may be caused by anthropogenically determined erosion of the soils in the catchment (Klimek et al., 1997, 2006; Klimek, 2003; Kukulak, 2004; Kalicki, 2006; Wójcicki and Marynowski, 2012 and Michno, 2013).

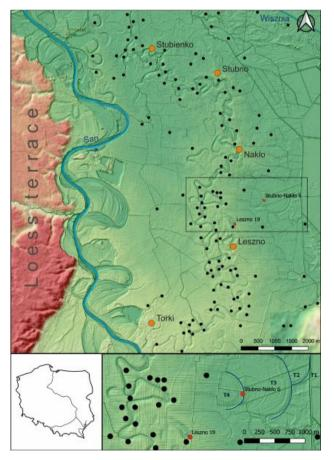


Fig. 1. Location of Leszno 19 profile and Stubno-Nakło 6 profile (red dots) and distribution of 131 archaeological sites on the alluvial ridge of the San river; T1, T2, T3, T4- systems of palaeochannels and alluvial fills.

The aim of this study is a statement if sedimentological changes observed in the palaeochannel fill sediments are concurrent with settlement phases and changes in human activity, expressed by number of archaeological sites discovered in the environs of profile and how these changes were recorded in the transformation of vegetation.

2. STUDY AREA

The studies were carried out in the San river valley in the eastern part of the Sandomierz Basin, north of Przemyśl town, at the locality of Leszno village. At this stretch, the San river valley cuts through a Pleistocene loess terrace with a height of 20–30 m above river level (201–217 m a.s.l.) (Fig. 1). In the bottom of the valley there are Holocene terraces: upper floodplain with a height of 8–10 m (188.5–192 m a.s.l.), a width of 8–10 km, with unevenly aged generations of palaeomeanders, and a lower floodplain with a height of 5–6 m above river level (Fig. 1).

On the surface of the lower floodplain numerous young palaeochannels, typically filled with water, with a system of meander point-bars occurred. San is a largest Carpathian tributary of the Vistula river. The length of river is 443.1 km, and drainage basin area is 16877 km^2 (Atlas podziału..., 2005). The contemporary winding and regulated channel of the lower San river, with a width of 70–100 m, is characterised by a gradient of 0.33%. The Leszno 19 profile is situated in the 181 km of river length, and closed the drainage basin area of 4655 km^2 . In the south-east part of the study area a fragment of loess plateau with an altitude of up to 300 m a.s.l. occured (Fig. 1).

The studies conducted thus far enabled recognition of the structure of the San river valley bottom at this stretch as well as distinguishing several systems of Late Vistulian and Holocene palaeochannels (Klimek et al., 1997; Gebica et al., 2017, Kołaczek et al., 2017). Those studies documented a buried Vistulian terrace level (level T1) (Fig. 1), an alluvial plain from the Younger Dryas (level T2) dissected by the large-radius palaeochannel of the San river (r=700 m, w=100 m) as well as the adjacent zone of meander point-bars (level T3) (Gebica et al., 2017). These Late Vistulian system of palaeochannels is truncated by Preboreal paleomeander (T4). The drill of studied profile Leszno 19 was made within a small palaeochannel of the San river (r=70 m, w=50-60 m), being a part of the youngest system of palaeochannels (Gebica et al., 2017), probably related to the stage of the Late Holocene avulsion determined by local factors. Such situations are described for other areas (Gebica, 1995 and Kiss et al., 2015) but are unknown in the foreland of the Eastern Carpathians. This system is located on a natural, 2 km wide alluvial ridge on which numerous archaeological sites are found (Fig. 1). This ridge rises from 1 to 2 m above the floodbasins with Late Vistulian and Preboreal palaeochannels neighbouring to the east. This youngest

system of palaeochannels of the San river consists of a winding and shallow trough with indistinct erosion edges, with a width ranging from 20 to 50 m and cut-off older palaeomeanders. It is likely that studied palaeochannel at Leszno belongs to that older system of palaeomeanders (Gębica *et al.*, 2017).

3. METHODS AND MATERIALS

Archaeological methods

The research procedure applied to investigation of the archaeological sources corresponds to the assumed objective of the study which is consistent with the classical settlement archaeology (Jankhun, 1983). It is a specific research sub-discipline that has also been shaped on the grounds of Polish archaeology since the 1960-1970s (Dymaczewski, 1966; Kruk, 1973 and Kurnatowski, 1978). The basis for the interdisciplinary analysis (e.g. Kruk et al., 1996) is in this case a thorough recognition (mapping) of the archaeological sites and classifying them according to their chronology, function and size. For this purpose, surface studies are conducted in the area consisting in recording all tangible traces of human activity (sites). Recently, also photographs taken from the air (aerial photography, drones) have been used as well as laser scanning (LIDAR). The final effect is the drawing up of maps with marked sites from the individual chronological intervals. They allow to define settlement preferences and to draw conclusions concerning the intensity of settlement in this area. Also the scale of the studies is important; they can serve the purpose of both microregional studies and studies carried out on a considerably larger spatial scale.

Sedimentological methods

The Leszno 19 profile, with a depth of 2 m, was taken using an Instorf sampler in 2016. At the site, a whole sediment core was collected for sedimentological and palynological analysis. A detailed macroscopic description of the sediments, collection of samples for the sedimentological analysis as well as the laboratory analysis were carried out at the Geomorphology Laboratory of the Institute of Geography and Spatial Management of the Jagiellonian University in Krakow. In the macroscopic description of the core, 22 sediment layers were distinguished with thicknesses between 3 and 25 cm, varied with respect to grain size, colour, organic content and the type and degree of decomposition of the organic matter (Table 1). Structural features of the deposits were also described, such as thickness of the laminae (strata) and their location in the vertical profile, the type of lavering (bedding) and the sedimentation boundaries.

Table 1. Macroscopic description of Leszno 19 profile.

Layer depth	Description of deposits	Sample	Sample depth
(cm)		no.	(cm)
0–12	Clayey peat with macrofossils (poorly decomposed), overgrown with small roots	1 2	5-6
12–37	Clayey silt, grey-brown, organic, with single plant remains, overgrown with small roots		14–15 32–33
37–45	Clayey peat, sticky, brown with plant remains, overgrown with small roots	3 4	41-42
	Clayey peat, well decomposed, brown with macrofossils		
	Clayey silt, grey, with organic matter	5	55–56
58-69	Silt with clay, decomposed macrofossils, redeposited fragments (aggregates) of grey clayey silt	6	60–62
60.78	Clayey silt: 69-71 cm massive clayey silt	7	69–70
	71–78 cm laminated grey silt, separated by organic laminate (organic lamina thicknesses of 3–4 mm)	8	73–74
	Clayey silt, light grey-olive, massive, overgrown by vertical roots with plenty of macrofossils	9	79–80
	Organic silt, brown, dispersed organic remains, silt aggregates	10	83–84
	Silt with clay, massive, organic grey-brown-olive, with macrofossils, roots	11	89–91
04 00	Bulk sediment collected for radiocarbon dating ¹⁴ C date: 2310±70 BP (MKL-3230) (754–180 BC)		
	Organic silt, clayey, grey-brown, remains of water plants, redeposited fragments (aggregates) of clayey	12	101–102
99-170	silt	13	111–112
	Bulk sediment collected for radiocarbon dating ¹⁴ C date: 2850±60 BP (MKL-3231) (1210–850 BC)		
125-130/133	Organic silt, grey-brown, with macrofossils, lower boundary oblique to 133 cm	14	129–130
130/133–136	Transitional layer, clayey silt with organic matter, clay aggregates	15	133–134
	Clay olive, massive, small plant remains	16	141–142
147–160	Organic silt, grey-olive-brown, disperse organic matter, with plant remains, lower boundary oblique	17	154–155
	Clayey silt light grey-olive, organic remains	18	163–164
	Clayey silt grey-olive, disperse organic matter	19	169–170
	Silt grey-olive-brown, with disperse organic matter, in the top organic lamina thicknesses of 2-3 mm	20	176–177
	Coarser silt, organic laminate (at the depth 187–188 cm and 190–191 cm)	21	185–186
193–200	Clayey silt, grey-olive, massive	22 23	187–188 195–196

A total of 23 sediment samples were collected for detailed laboratory analysis. The characterisation of the sediments was aimed at correlating their textural features and structure with the results of the pollen analysis and with the archaeological data. Analysis were performed for grain size distribution as well as organic carbon and calcium carbonate contents. At the initial stage, the samples were dried and the organic remains visible with the naked eye were removed; afterwards the samples were analysed by sieving techniques. The particles coarser than 1 mm were not found, so the grain size analysis was made by laser diffraction using a Mastersizer 3000 laser particle size analyser. The measurements were compiled into fraction intervals 0.5 phi scale. Using the Gradistat 5.11 PL beta software, the following grain size indices (parameters) using Folk's and Ward's formulae (1957) were calculated: mean diameter (Mz), standard deviation (sorting) (δ_I), skewness (Sk_I) and kurtosis (K_G). Carbon content was determined by means of a CHNS Vario Micro Cube elemental analyser; based on the results obtained the organic matter content was calculated. The calcium carbonate content was determined macroscopically based on the reaction of the sediments with 10% HCl. Effervescence reaction was not observed in any of the samples; therefore, calcium carbonate content in the sample at the level of <1% was assumed as the result.

Pollen analysis

For palynological studies 25 samples with a volume of 1 cm³ each, collected from the core at intervals of 5-10 cm were prepared. A modified Erdtman acetolysis method was used, including KOH and HCl digestion, HF treatment (Berglund and Ralska-Jasiewiczowa, 1986), and with addition of Lycopodium tablets with the indicated number of spores (Stockmarr, 1971) in order to determine the concentration of sporomorphs. Pollen grains were counted microscopically at ×400 and ×1000 magnifications on the surface of several slides, until the sum of at least 500 arboreal pollen (of trees and shrubs) was reached. The percentage values of terrestrial taxa presented in the pollen diagram are based on the sum of arboreal [AP] and non-arboreal pollen [NAP] of terrestrial plants, excluding local taxa. The percentage pollen values of aquatic and swamp taxa, and spores of cryptogams were determined on the basis of the total sum plus the number of the respective sporomorphs. The results are presented in pollen diagram drawn on a chronological scale with POLPAL software (Nalepka and Walanus, 2003). Local Pollen Assemblage Zones (L PAZ) were distinguished in the pollen diagram based on both the traditional method of spectra comparison and the ConSLink numerical method.

Radiocarbon dating

The layers for conventional radiocarbon dating were selected on the basis of significant changes of vegetation

recorded in the pollen data. The samples were radiocarbon dated at the Absolute Dating Laboratory at Skała near Krakow. The obtained dates were then calibrated using depth-age scales (Walanus, 2015) based on the IntCal13 calibration curve (Reimer et al., 2013). As the number of radiocarbon dates from the studied profile was insufficient for the construction of a depth-age model, we also used ages interpolated from Stubno-Nakło 6 and Zariczczja pollen sequences (Czopek et al., 2018). The basis for interpolation were similarities of changes in taxonomical composition and frequency of pollen taxa. The historical information on the origins of the Leszno village (formerly Poździacz) in AD 1463 was used as additional information correlated with the strong increase in cereals cultivation and deforestation. Due to the indirect (not precise) dating the chronology of the upper part of profile should be treated with caution (Table 2, Fig. 2).

4. RESULTS

Archaeological research

The archaeological sites registered within the alluvial ridge of the San river (**Fig. 1**) represent all epochs and cultures distinguished in south-east Poland. The analyzed territory covers the right bank of the San river valley (in the area of the Leszno profile) with an area of 72.5 km². 131 sites were registered there (including 50 located above the profile), in which 271 settlement facts were identified (**Table 3**) (most of the sites were used in more than one period, and several had rich materials of different chronology, each of which is determined as "settlement fact"). The area of detailed research is a part of the entire Wisznia river basin (in total 1260 km²), constituting its western edge, delimited by the San river valley. A series of 271 settlement facts from this area, compared

Table 2. Radiocarbon dates from the Leszno profile and ages interpolated from the closest pollen profiles, used for the construction of the depth-age model.

No	Name of sample	Laboratory code	Age ¹⁴ C (BP)	Calibrated age BC/AD (95.4% probability)
1	Leszno, LE/2016, 94–99 cm	MKL-3230	2310 ± 70	745–687 BC (4.1%) 665–644 BC (1.3%) 552–183 BC (90.1%)
2	Leszno, LE/2016, 120–125 cm	MKL-3231	2850 ± 60	1210-894 BC (93.9%) 871-853 BC (1.5%)
3	*Stubno-Nakło 6/1, 112–114 cm; (1.1 km from Leszno 19)	MKL-2546	4960 ± 90	3964-3632 BC (94%) 3558–3538 BC (1.4%)
4	*Zariczczja, Z- 2/2015, 18–20 cm; (<i>ca.</i> 25 km from Leszno 19)	MKL-2995	300 ± 35	AD 1484–1660 (100%)

[*] interpolated data

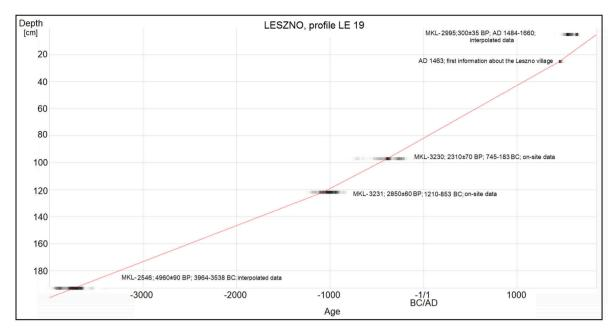


Fig. 2. Depth-age model of the Leszno 19 profile.

with materials (1772 sites with 3612 settlement facts) (**Table 3**) from the entire Wisznia river basin (Czopek *et al.*, 2018) clearly indicates that it is fully representative.

Even an overall summary (**Table 3**) clearly indicates a systematic increase in the number of sites with materials with the successive cultures until the Early Iron Age (Czopek *et. al.*, 2018). The largest number of sites is noted for the chronological interval of the Late Bronze Age and Early Iron Age, which is well identified in the sources and traditionally associated with the Tarnobrzeg Lusatian culture, which probably testifies to intensified settlement activity (Nogaj-Chachaj *et al.*, 2005). It is worth remarking that the climatic conditions between the 9^{th} and 3^{rd} centuries BC were not very favourable for settlement and economic development – the so-called "Cold Iron Age" (Marks, 2016) which should also be associated with a period of increased humidity. It is climatic conditions that are taken to account for the clearly identifiable change in the economic structures of the prehistoric communities in the Early Iron Age which

Settlement facts	Absolute chronology	San-Region (72.5 km ² – Fig. 1)		Wisznia-Region (1260 km² – Czopek e <i>t. al.</i> , 2018)	
		No	(%)	No	(%)
Number of recorded settlement facts	-	271	100.0	3612	100.0
Palaeolithic/Mesolithic	until 6 th millennium BC	1	0.4	24	0.7
Neolithic	6 th -3 th millennium BC	12	4.4	276	7.6
Stone Age	until 3 th BC	19	7.0	224	6.2
Early Bronze Age (Mierzanowice culture)	24th-18th century BC	15	5.5	176	4.9
Older/Middle Bronze Age (Trzciniec culture)	18th-13th century BC	33	12.2	193	5.3
Late Bronze Age and Early Iron Age (Tarnobrzeg Lusatian culture and related materials)	13 th -5 th century BC	42	15.5	692	19.2
Pre-Roman period and Pomeranian culture	5/4 th -1 th century BC	1	0.4	14	0.4
Roman Period (Przeworsk culture)	1 th -5 th century AD	44	16.2	283	7.8
Prehistoric Periods	until 5/6 th century AD	30	11.1	240	6.6
Early Middle Ages	6/7 th -13 th century AD	30	11.1	584	16.2
Late Middle Ages and Modern Period	14 th -18/19 th century AD	43	15.8	751	20.8
Indeterminate chronology	?	1	0.4	155	4.3

Table 3. Number of settlement attributed to the particular cultures and periods at the 131 archaeological sites on the area of 72.5 km² in the San river valley.

involved an increased role of breeding at the expanse of crop agriculture (Ostoja-Zagórski, 1982).

The next stage in the development of settlement, *i.e.* the pre-Roman period, is very scarcely represented in the sources. After this, already in the first centuries of the Common Era, another increase in the number of sites is noted. This activity should be connected with the population of the Przeworsk culture and the climatic conditions, optimal for its development (Roman Optimum) in the 1st century AD (e.g. Dobrzańska and Kalicki, 2003; Dotterweich, 2008; Büntgen *et al.*, 2011 and Marks, 2016).

A more detailed comment is required concerning the situation in the late Subboreal and early Subatlantic periods. Until recently, materials of the Pomeranian culture, which should be dated to the $5^{th}-4^{th}/3^{rd}$ century BC, were not distinguished either in the region concerned or in the wider territorial context of the whole basin of the upper and middle San. The latest discoveries and studies clearly corroborate its presence by both burial (not far from the area being discussed, i.e. Nienowice - Czopek, 2013) and settlement discoveries (e.g. Jarosław - Czopek, 2014). These are, however, sparse sites which evidence a clear attenuation of the settlement processes. It is significant in this context that the Pomeranian culture is above all known for graves and small cemeteries, which indirectly points out to a different model of economy preferring breeding while maintaining substantial mobility of the groups.

Sedimentological analysis

Taking into account the values of the grain size parameters (Folk and Ward, 1957) and the organic matter content, 5 lithological units can be distinguished in the Leszno 19 profile (**Fig. 3**). The palaeochannel is mainly filled with silty-clayey sediments (Mz = 5.8–7.9 phi) with an organic matter content gradually increasing towards the top (from 3.0% to 26.3%). The sediments do not contain calcium carbonate. The sorting of the sediments is poor across the entire profile (δ_1 =1.6–2) while skewness (Sk) changes from negative (–0.1) to positive (0.2).

The bottom part of the profile, at the depth of 160–200 cm, is dominated by laminated and massive silt with dispersed organic content decreases towards the top of the unit from 6.1% to 3.0%. The mean diameter value (Mz) increases towards the top from 6.6 to 7.2 phi. The sediment is characterised by negative skewness (Sk = -0.01 - -0.06) and poor sorting ($\delta_I = 1.64 - 1.85$).

Between 160 cm and 130–133 cm there occurs massive silt with a small amount of remains of water plants and organic contents in the range of 3.0–5.4%. The mean grain diameters (Mz) are in range of 6.2–6.3 phi. The sediment is poorly sorted ($\delta_1 = 1.9$ –2.0) and positively skewed (Sk = 0.7–0.8).

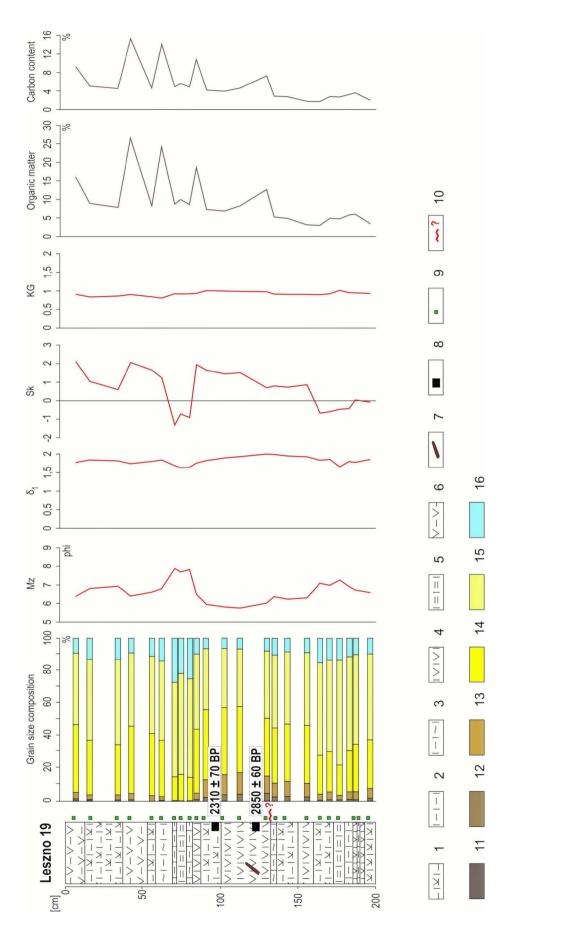
At the depth of 130–133 cm, a clear (obliquely running) sedimentation boundary is marked and highlighted by the occurrence of a silt deposit containing organic matter, formed in the bottom of redeposited fragments (aggregates) of clayey silt. They are overlain to the depth of 85 cm by silt deposits containing a small fraction of organic matter (7.0–18.5%) and the greatest proportion of sand fraction (0.25–0.063 mm) in the whole profile, *i.e.* 15.0–16.5% (**Fig. 3**). The mean grain diameters (Mz) assume values in the range of 5.7–6.5 phi. The sediment is characterised by poor sorting ($\delta_I = 1.8$ –2.0) and positive skewness (Sk = 0.07–0.16).

At the depth of 69–85 cm a clear reduction in the sediment fraction sizes occurs as well as a change in the grain size indices. In the given depth interval in the bottom of the layer, there is present organic silt with soil aggregates overlain by laminated silty-clayey and organic sediments, with massive clayey silt in the top. The sediments are characterised by the greatest proportion in the whole profile of the finest fraction of sediments (clayey <0.002 mm) from 44% to 51% and a small content of organic matter (8.5–9.7%) (**Fig. 3**). The mean grain diameters (Mz) assume the highest value in the profile (7.7–7.9 phi). The sediments are characterised by poor sorting ($\delta_I = 1.62-1.68$) and negative values of skewness (Sk = -0.7 - -0.12).

In the depth of 45–69 cm there is present clayey silt with organic remains and clayey soil aggregates as well as a layer of well-decomposed peat. From the depth of 45 cm to the top of the profile, it is clayey peat that prevails; it is poorly decomposed and has the highest content of organic matter from 7.8% to 26.3%. The mean sediment grain diameters (Mz) assume values from 6.4 to 6.9 phi.

Palynology

In the Leszno pollen sequence documenting vegetation changes from ca. 3500 BC until present, four local pollen assemblage zones (L PAZ) were distinguished (Fig. 4). The first one, L PAZ LE 1 (Corylus-Quercus-Ulmus; 193-140 cm; ca. 3500-1700 BC) is characterized by initially high values of Ulmus pollen (approx. 21%), decreasing from ca. 3300 BC (down to 5%), and accompanied by a significant increase of Corylus avellana (up to 38%) and *Ouercus* (up to 22%) in the younger part of this zone. The constant values of *Alnus* pollen (up to 12%), and a more fluctuating share of Pinus sylvestris (up to 20%) and Tilia (up to 8%) are noted as well as low but continuous occurrence of Picea abies, Betula, Carpinus betulus, and Fraxinus excelsior (see also Wacnik, 2018). Until the end of this zone the ratio of arboreal/nonarboreal pollen is approx. 90/10 and the concentration of pollen is low until 2700 BC (approx. 80,000 pollen/cm³) and then increases up to approx. 600,000 pollen/cm³. The increasing share of pollen of herbaceous plants, especially of Poaceae, Apiaceae, Aster type, Cyperaceae, and Artemisia is observed from 2260 BC.



During L PAZ LE 2 (Carpinus-Ouercus-Corvlus; 140-80 cm; ca. 1700-50 BC) a decrease of Quercus, C. avellana, and Alnus pollen values and increase of Pinus sylvestris (up to 19%), Carpinus betulus (up to 10%), as well as Fagus sylvatica (up to 5%) are recorded. Extremely strong fluctuation of both AP and NAP values occurs between 600 BC and 50 BC. These changes indicate an opening of the forests due to local tree cutting. Earlier on, the quantities of arboreal pollen were more or less constant. Among the herbaceous taxa, human indicators are frequent and represented e.g. by a continuous curve of Triticum type pollen (besides single pollen grains of other crops: Hordeum type, Avena type and Secale cereale) as well as Artemisia, Chenopodiaceae, and Polygonum aviculare type, especially between ca. 610 and 190 BC (102-87 cm). The constant presence of cereal pollen started in the time of the Trzciniec culture and increased in the time of the Lusatian culture. The fast rise of Filicales monolete and regular presence of the Thelypteris palustris spores as well as pollen of Typha latifolia, Phragmites australis and Potamogeton reflect the ongoing process of plant succession in the oxbow itself (Wacnik, 2018).

The distinguishing feature of L PAZ LE 3 (Betula-Fagus-Alnus; 80-40 cm; ca. 50 BC - AD 1100) is a strong increase of light-demanding, pioneer Betula (with culmination up to 48% and the highest pollen concentration of 184,500 pollen grains/cm³; pollen accumulation rate = approx. 68,300 pollen grains/year/cm²) and *Alnus* (up to 14%) as well as a decrease of Corvlus avellana. The increase of pollen values of Pinus sylvestris (up to 24%), *Quercus* (up to 15%), and *Carpinus betulus* (up to 8%) is noted once again after the strong fall at the beginning of the zone. The highest frequency in the whole profile is reached by Fagus sylvatica (7%) and Abies alba (5%). The mean value of non-arboreal pollen grains reaches approx. 30% between 80 BC and AD 470, then decreases. Poaceae reach the highest value of 28% at ca. AD 200. Taxa preferring different types of habitats including more dry (Plantago lanceolata, Centaurea jacea type, Jasione montana) and fresh to wet (Cyperaceae, Filipendula, Lychnis type, Lytrum) are recorded (see also Wacnik, 2018; Fig. 2). A continuous presence of cereals: Triticum type and Secale cereale is noted as well as Cannabis/Humulus type pollen (up to 2%).

From the beginning of the L PAZ LE 4 (NAP-Pinus; 40–5 cm; ca. AD 1100–1850) parallel to the reduction of values of most tree taxa such as Pinus sylvestris, Quercus, Alnus, Carpinus, Betulus, Fagus sylvatica and Corylus avellana, a strong increase of herbaceous plants both cultivated (Triticum type; up to 5%, Secale cereale; up to 8%, Fagopyrum; up to 1%, and Cannabis/Humulus; 3%) and ruderals and weeds (Centaurea cyanus, Chenopodiaceae, Polygonum aviculare type) is noted. The pollen values of Poaceae (up to 20%), Cyperaceae (up to 9%), Apiaceae (up to 8%), and Plantago lanceolata (up to 1.5%), representing chiefly the grassland communities are high. The arboreal/non-arboreal pollen ratio reaches up to 45/55 in *ca*. AD 1640 (mean value 65/35).

5. DISCUSSION

Development of local vegetation

In the period between *ca.* 3500 BC and 1700 BC the Leszno area was overgrown by mixed forests with a predominance of pine, oak, and birch. There also occurred different types of deciduous woodland communities. Some of them were dominated by oak and hazel while others where characterized by a high share of oak, elm, linden, hazel, with admixture of ash, hornbeam, and maple. On wet, marshy habitats alder woods as well as elm and ash cars could have developed. The initially small patches of open habitats covered with grasslands increased. The appearance of first *Triticum* type pollen confirmed the wheat cultivation conducted in the oxbow vicinity, in the time of the Mierzanowice culture development.

During the period ca. 1700-50 BC pine-oak forests with birch became more common. In the composition of deciduous oak-hornbeam forests the Holocene latecoming trees such as hornbeam and beech gained importance. Linden and elm were a small admixture in this type of woodland. Hazel grew in the undergrowth. Alder woods developed in wet habitats. Fir stands appeared in the region. The surface of woodlands was reduced at ca. 620-350 BC most probably as a result of agricultural and settlement activity of the Lusatian culture. Deforestation facilitated the spreading of grasslands. Fields used for cultivation of cereals were located not far from the oxbow. The regular presence of cereals started in the time of the Trzciniec culture but the local agriculture became more intensive in the later phase of the Lusatian culture (ca. 500 BC). Between ca. 350 BC and 200 BC the representation of crops decrease though share of ruderals/weeds and grasslands taxa was still high.

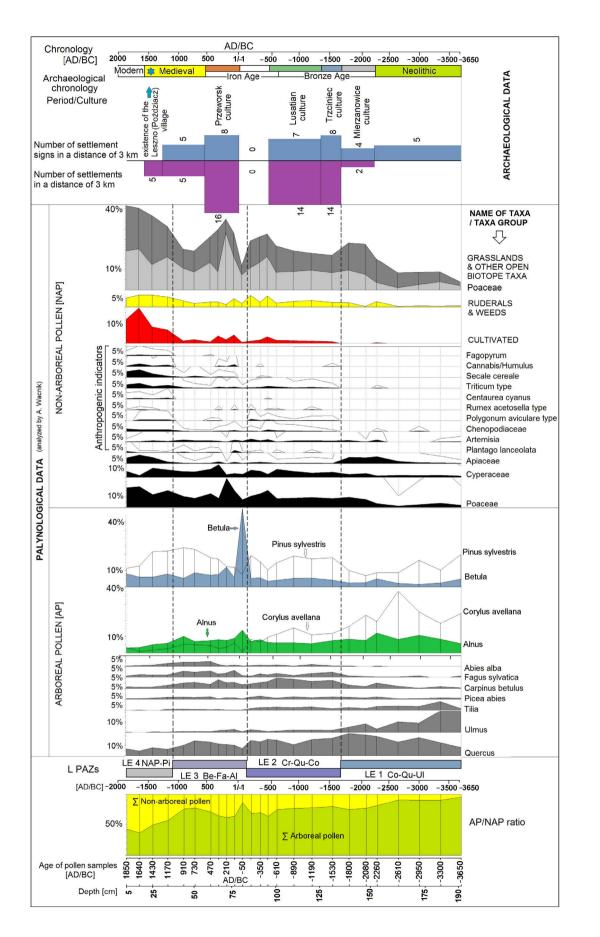
In the period between ca. 50 BC and AD 1100 the mixed pine-oak forests with admixtures of birch and spruce were the most widespread types of woodlands but forest in the type of the present Tilio-Carpinetum community also occurred. Alder woods with birch could have slightly increased their surface area. The characteristic short-lasting expansion of birch, recorded in the pollen sequence at ca. 50 BC, may reflect the episodic development of birch dominated semi-natural woods on areas previously cleared and then abandoned. However, it cannot be ruled out that high culmination of birch pollen is an effect of accidental overrepresentation. The archaeological data showed a weakening of settlement in the region from the 4th century BC to the beginning of the Common Era. The changes in the settlement intensity could have stimulated a secondary succession on postagricultural fallow lands and unused grasslands. The local range of this phenomenon is supported by the fact that it has not been known from the Sandomierz Basin so far but it was observed for example in northern and northeastern Poland (Wacnik et al., 2012; Szal et al., 2014). Significant decrease of arboreal taxa (such as pine, oak, and spruce) which started already in the 1st century AD suggest the renewed reduction of the woodland cover. Deforested land was used as farmland by the Przeworsk culture community that inhabited the area for the next centuries and left remains of 16 settlements at a distance of 3 km from the studied palynological site (Fig. 4). The increase of herbaceous taxa, marked by the highest representation of Poaceae and a significant share of anthropogenic indicators, especially crops such as wheat, oat and rye as well as hemp and/or hop was related to the economic development of the area. In the 5th/6th centuries AD there was another increase in the share of e.g. pine, fir, oak, and beech as well as a small reduction in the number of human indicators which probably resulted from the weakening of the anthropogenic exploitation of the area. The large-scale woodland clearance was initiated in the 12th century AD. Most of oak-hornbeam forests and alder woods have been grubbed up in the Middle Ages and in the Modern Times. Patches of mixed pine dominated forests, with spruce and oak stayed restricted to a small surface. The reduction in tree stands resulted from the enlargement of grasslands and arable land used for cultivation of cereals, buckwheat, and hemp and/or hop.

Reflection of human impact in environmental changes

The increase in the sediment fraction size, including the share of fine-grain sand, and the presence of soil aggregates from the depth of 130-133 cm clearly coincides with the end of the settlement of the Mierzanowice culture and the beginning of the settlements of the Trzciniec culture in the Early Bronze Age (18th-13th centuries BC). It falls immediately above the pollen zone border between the L PAZ LE 1 and L PAZ LE 2 which reflects significant changes in the local vegetation. The increase in the proportion of pine, hornbeam and beech as well as the reduction of oak, elm, and hazel in the composition of the forest communities took place concurrently with the development of agriculture. In the pollen diagram, from ca. 1530 BC (depth of 132 cm) there begins a constant presence of cereal pollen, the indicators of the local crops and the presence of arable land (Fig. 4). These changes resulted in increased supply into the riverbed of mineral material (sandy silts) originating from soil erosion in the deforested areas. Prevailing share of silts fraction (60-75%), poor sorting (1.6-2 phi) and mean grain size (Mz) ranges from 5.7 to 7.9 phi indicate, that main source of supply for sediments deposited from suspension in palaeochannel were loess deposits. A clear boundary is formed by Mz= 6.5 phi. Above this value skewness (S_k) is negative, below this value it is positive. This statement is accordance with the sedimentological characteristics of overbank deposits from Vistula river valley near Kraków

(Kalicki, 1991). Changes in skewness from positive to negative values may indicate large differentiation in dynamics of overbank deposits sedimentation.

Similar changes in the composition of the vegetation and the presence of indicators of crop plants in the zone dated to 1440-980 BC were observed in the palaeochannel filling of the Wisłok river at the confluence with the San river at Grodzisko Nowe (Gebica et al., 2008). Furthermore, the layer of sediments at the depth of 85-69 cm with the highest proportion of the finest clav fraction may indicate the recession of agriculture (reduction of cultivation or abandonment of arable land), which resulted in decreased (reduced) supply into the riverbed of the coarser fraction of mineral material. The aforementioned layer in the pollen diagram corresponds to the next border between pollen zones (L PAZ LE 2 and L PAZ LE 3; Fig. 4) and further changes of vegetation. In the period from ca. 200 BC to the beginning of the Common Era (depth of 87-80 cm), a decrease was observed in the representation of cereals and grassland taxa with a relatively higher representation of ruderals and weeds. At the depth of 82 cm, a high value of birch pollen was recorded and one of the possible interpretations of this phenomenon was the development of birch dominated forests on the postagricultural lands. Another increase in the supply of coarser silt material and soil aggregates was observed in the profile above the depth of 69 cm. In the pollen sequence, from ca. AD 200 (depth of 72 cm), there is visible re- increase in the proportion of anthropogenic indicators related to the activity of the Przeworsk culture in the Roman period (the first centuries AD). The settlement of this culture, like the later settlement of the Early Middle Ages (from the 6th century AD), is documented with numerous archaeological sites in close vicinity of the study site. The period, which may be identified with the accumulation of a layer of the finest-grained sediment, should thus be placed between the decline of the very resilient settlement from the Early Iron Age (from the 5^{th} -6th centuries BC), which is clearly visible in the entire region, and the once again intensified settlement activity from the Roman period (from the 1st century AD), which is marked in the sediments by a greater proportion of the coarser suspension material. It can be thus assumed that the recession of agriculture concerns the pre-Roman (La Tène) period. The number of sites from that period is significantly smaller as compared with the earlier and later periods. The settlement decline in the La Tène period is also marked in the pollen diagram of the San palaeochannel at Kopki village north of Sarzyna (Bałaga and Taras, 2001, 2005). Studies carried out in the San river valley corroborate the earlier reports form central Poland concerning the phase of late La Tène stabilisation of valley slopes and bottoms resulting from the recession of settlement and also from the ensuing increase in the compactness of forests as well as the natural regenerations of degraded forests (Twardy et al, 2004).





6. CONCLUSIONS

The increase in the fraction size in the Leszno 19 profile correlates well with the increase in man's activity in the 2nd and the 1st half of the 1st millennia BC (the decline of the Mierzanowice culture, the Trzciniec culture, the Tarnobrzeg Lusatian culture (and related elements) as well as in the 1st millennium AD (the Przeworsk culture and the early Medieval settlement) what is also manifested in both archaeological and palynological data. Whereas the decrease in the supply of mineral material into the river channel attributable to the period of recession of settlement between the 4th and the 1st centuries BC, is supported only by a decline (although not total disappearance) of anthropogenic indicators. This is corroborated by the archaeological materials which reveal a significant reduction in the number of dated sites originating from that chronological interval. This contrasts particularly sharply with both the period preceding this stage (the early part of the Early Iron Age, i.e. the 8th-5th centuries BC) and the following period (the Roman period, *i.e.* the 1st-4th centuries AD). Both can be termed as prehistorical optima with respect the intensity of development in the Wisznia river basin along with a part of the San river valley (Czopek et al., 2018). These changes are caused not only by the cultural transformations but also by the suggested change in settlement preferences among the community of the Pomeranian Culture in the 5th-3rd centuries BC. It is assumed that the economy of that time 'was based on various forms of exploitation of the natural environment' (Ostoja-Zagórski, 1995) emphasising however some essential changes in comparison with the previous period. They concerned a different crop structure (barley-dominated) and a definite increase in the significance of animal breeding (Łuka, 1974; Czopek, 1992 and Kwapiński, 1995). Thus, both of these aspects, *i.e.* the reduced intensity of settlement and/or the changed management practices in agriculture, should be taken into consideration when interpreting the differences found (or in searching for the causes of their changeability) concerning the grain size distribution of the sediments filling the San palaeochannel.

An additional value, very essential from the point of view of archaeology, is the fact that the change in the grain size distribution observed in the Leszno 19 profile is attributable to the Early Iron Age. Due to the flattening of the calibration curve of the radiocarbon dates, we do not have at our disposal any precise determinants that would invigorate the interpretation of the cultural processes taking place in that age. Thus far, the numerous attempts at absolute dating, also by means of dendrochronology or thermoluminescence (Czopek *et. al.*, 2013), have not brought about the expected outcomes. This is why the observations of the changes in the grain size distribution in the sediments discussed in the paper are so important. They encourage us to undertake further studies and analyses. There are plans for the future to once again

collect cores from the oxbow lake and subject them to a detailed geochemical analysis, e.g. for phosphorus content which indicates man's economic activity. It is also worthwhile to note that in the light of the most recent analysis concerning settlement and cultures in the valleys of the San and the Wisznia rivers (Czopek *et. al.*, 2018), the Early Iron Age appears to be a period of dynamic settlement and culture related changes in which natural conditions probably played an essential role.

ACKNOWLEDGEMENTS

This publication was financially supported by the National Science Centre (NCN, project No. 2013/09/B/HS3/04277, titled "Cultural and settlement changes in the Wisznia river basin in the Bronze Age and the early Iron Age in the context of transformations of prehistoric and early medieval ecumene". Palynological studies were partly financed by the W. Szafer Institute of Botany, Polish Academy of Sciences, through its statutory funds.

REFERENCES

- Atlas podziału hydrograficznego Polski, cz. II, Instytut Meteorologii i Gospodarki Wodnej, Warszawa, 2005.
- Bałaga K and Taras H, 2001. Development of vegetation and settlement near Kopki in the Sandomierz Basin during the last 4000 years. *Acta Palaeobotanica* 41(1): 69–81.
- Bałaga K and Taras H, 2005. Rozwój osadnictwa pradziejowego w północno-wschodniej części Kotliny Sandomierskiej na tle przemian szaty roślinnej. In: Kuraś M, ed., Archeologia Kotliny Sandomierskiej. (The development of prehistorical settlement in the north-eastern part of Sandomierz Basin in relation to the development of vegetation). Rocznik Muzeum Regionalnego w Stalowej Woli 4: 77–94.
- Berglund BE and Ralska-Jasiewiczowa M, 1986. Pollen analysis and pollen diagrams. In: Berglund BE (ed) Handbook of Holocene paleoecology and paleohydrology. Wiley, Chichester, pp 455–484.
- Büntgen U, Tegel W, Nicolussi K, McCormick M, Frank D, Trouet V, Kaplan Jed O, Herzig F, Heussner K, Wanner H, Luterbacher J and Esper J, 2011. 2500 years of European climate variability and human susceptibility. Science 331: 578–582, DOI 101126/science.1197175.
- Czopek S, 1992. Południowo-wschodnia strefa kultury pomorskiej, (South-Eastern Pomeranian Culture Zone). Wydawnictwo Muzeum Okręgowego, Rzeszów:
- Czopek S, 2013. Bemerkungen zur Pommerschen Kultur in Südostpolen. (Remarks on the Pomeranian Culture in the south-east Poland). Sprawozdania Archeologiczne 65: 225–243.
- Czopek S, 2014. Stanowisko 158 w Jarosławiu, woj. podkarpackie. Cześć II Osadnictwo od starszej epoki brązu do okresu rzymskiego. (Site 158 in Jarosław, Podkarpackie Province. Part II. Settlement from the Older Bronze Age to the Roman Period). Rzeszów: 5–207.
- Czopek S, Kusiak J and Trybała-Zawiślak K, 2013. Thermoluminescent dating of the Late Bronze and Early Iron Age pottery on sites in Kłyżów and Jarosław (SE Poland). *Geochronometria* 40(2):113– 125, DOI 10.2478/s13386-013-0102-0.
- Czopek S, Trybała-Zawiślak K, Wojceszczuk N, Osaulczuk O, Bobak D, Gębica P, Jacyszyn A, Pasterkiewicz W, Pawliw D, Petehyrycz W, Połtowicz-Bobak M and Wacnik A, 2018. Przemiany kulturowo-osadnicze w dorzeczu rzeki Wiszni w epoce brązu i we wczesnej epoce żelaza w kontekście zmian prahistorycznej i wczesnohistorycznej ekumeny. (Cultural and settlement changes in

the Wisznia river basin in the Bronze Age and the Early Iron Age in the context of transformation of prehistoric and Early Medieval ecumene). Rzeszów: 1–705.

- Dobrzańska H and Kalicki T, 2003. Człowiek i środowisko w dolinie Wisły koło Krakowa w okresie od I do VII w.n.e. (Man and environment in the Vistula river valley near Kraków from I to VII c. AD). Archeologia Polski 48: 25–55.
- Dotterweich M, 2008. The history of soil erosion and fluvial deposits in small catchments of central Europe: Deciphering the long-term interaction between humans and the environment – A review. *Geomorphology* 101: 192–208, DOI 10.1016/j.geomorph.2008.05.023.
- Dymaczewski A, 1966. Kilka uwag o zadaniach i metodzie badań nad osadnictwem pradziejowym. (A few remarks on the tasks and method of studies on prehistoric settlement). Archeologia Polski 11: 267–289.
- Folk RL and Ward WC, 1957. Brazos bar, a study in the significance of grain-size parameters. Journal of Sedimentary Petrology 29: 3–27.
- Gebica P, 1995. Evolution of the Vistula valley and alluvial fans of the Raba and Uszwica rivers between Uście Solne and Szczurowa in the Vistulian and Holocene. *Geographical Studies*, part 5, Special Issue 8: 31–50.
- Gębica P, Czopek S and Szczepanek K, 2008. Changes of climate and prehistoric settlement recorded in deposits of the Wisłok palaeochannel in Grodzisko Dolne, Sandomierz Basin. *Sprawozdania Archeologiczne* 60: 295–323.
- Gębica P, Czopek S, Michno A, Sobucki M, Superson S, Wacnik A, Kołaczek P and Klimek M, 2017. Ewolucja doliny Sanu w rejonie Stubna – Nakła (Kotlina Sandomierska) w późnym vistulianie i holocenie – wstępne wyniki. XI Zjazd Geomorfologów Polskich, Naturalne i antropogeniczne uwarunkowania rozwoju rzeźby, (Evolution of the San river valley in the Stubno-Nakło environs (Sandomierz Basin) in the Late Vistulian and the Holocene - preliminary results). Streszczenia referatów i posterów, 13–15 IX 2017, Warszawa: 56–57.
- Jankhun H, 1983. Wprowadzenie do archeologii osadnictwa. (Introduction to settlement archeology). Warszawa.
- Kalicki T, 1991. The evolution of the Vistula river valley between Cracow and Niepołomice in the Late Vistulian and Holocene times. In: Evolution of the Vistula river valley during the last 15 000 years, *Geographical Studies part IV*, Special Issue 6: 11–37.
- Kalicki T, 2006. Zapis zmian klimatu oraz działalności człowieka i ich rola w holoceńskiej ewolucji dolin środkowoeuropejskich. (Reflection of climatic changes and human activity and their role in the Holocene evolution of Central European valleys). Prace Geograficzne IGiPZ PAN 204: 1–348.
- Kalicki T, Starkel L, Sala J, Soja R and Zernickaya VP, 1996. Subboreal paleochannel system in the Vistula valley near Zabierzów Bocheński (Sandomierz Basin). In: Evolution of the Vistula river valley during the last 15 000 years, *Geographical Studies part VI*, Special Issue 9: 129–158.
- Kiss T, Hernesz P, Sümeghy B, Györgyövics K and Sipos G, 2015. The evolution of the Great Hungarian Plain fluvial system – Fluvial processes in a subsiding area from the beginning of the Weichselian. *Quaternary International* 388: 142–155, DOI 10.1016/j.quaint.2014.05.050.
- Klimek K, 2003. Sediment transfer and storage linked to Neolithic and Early Medieval soil erosion in the Upper Odra Basin, southern Poland. In: Howard AJ, Macklin MG and Passmore DG, eds., Alluvial Archaeology in Europe, Balkema, Rotterdam: 251–259.
- Klimek K, Łanczont M and Bałaga K, 1997. Późnovistuliańskie i holoceńskie wypełnienie paleomeandra Sanu koło Stubna. (Late Vistulian and Holocene fills of the San palaeomeander in the Stubno environs). In: Łanczont M, ed., Seminarium terenowe: Glacjał i peryglacjał Kotliny Sandomierskiej i Przedgórza Karpat w okolicy Przemyśla, Krasiczyn 22–24 IX 1997, Wyd. UMCS, Lublin: 60– 71.
- Klimek K, Łanczont M and Nogaj-Chachaj J, 2006. Historical deforestation as a cause of alluviation in small valleys, subcarpathian loess plateau, Poland. *Regional Environmental Change*, Special Issue: PAGES Focus 5, 6, 1–2: 52–61, DOI 10.1007/s10113-005-0008-3.

- Kołaczek P, Gałka M, Apolinarska K, Gębica P, Superson S, Michno A, Harmata K, Szczepanek K, Płóciennik M, Gąsiorowski M and Karpińska-Kołaczek M, 2017. Lost in dating – about pitfalls related to absolute chronologies and sedimentation rates of Late Glacial and Early Holocene deposits from oxbow lakes in Central Europe. *Ouaternary Geochronology* 41: 187–201.
- Kruk J, 1973. Studia osadnicze nad neolitem wyżyn lessowych. Zakład Narodowy im. Ossolińskich. (The studies on the Neolithic settlement of the loess uplands). PAN, Wrocław–Warszawa–Kraków– Gdańsk: 267pp.
- Kruk J, Alexandrowicz SW, Milisauskas S and Śnieszko Z, 1996. Osadnictwo i zmiany środowiska naturalnego wyżyn lessowych. Studium archeologiczne i paleogeografoczne nad neolitem w dorzeczu Nidzicy. (Settlement and environmental changes on the loess uplands. Archaeological and palaeogeographical studies on the Neolithic in the Nidzica basin). Instytut Archeologii i Etnologii PAN, Kraków: 139pp.
- Kukulak J, 2004. Zapis skutków osadnictwa i gospodarki rolnej w osadach rzeki górskiej na przykładzie aluwiów dorzecza górnego Sanu w Bieszczadach Wysokich. (Reflection of effect of colonization and agricultural economy in the mountain river deposits, examplified by alluvia of the upper San river basin in High Bieszczady). Prace Monograficzne 381, Wyd. Naukowe Akademii Pedagogicznej, Kraków: 1–128.
- Kurnatowski S, 1978. Funkcje analizy osadniczej w procesach badawczych nauk geograficznych i historyczno-społecznych ze szczególnym uwzględnieniem archeologii i prahistorii. (The function of settlement analyses in research processes of geographical and socio-historical sciences with particural consideration for archaeology and prehistory). Przegląd Archeologiczny 26: 147–187.
- Kwapiński M, 1995. Zwierzęta w gospodarce i wierzeniach kultury pomorskiej. (Animals in the economy and beliefs of Pomeranian Culture) In: Węgrzynowicz T, Andrzejewska M, Andrzejewski J and Radziszewska E, eds., Kultura pomorska i kultura grobów kloszowych. Razem czy osobno, Warszawa, 361–367.
- Łuka LJ, 1974. Kilka uwag o roli hodowli w kulturze wschodniopomorskiej w świetle ostatnich badań archeozoologicznych. (Some remarks on the role of breeding in Eastern Pomeranian Culture in the light of recent archaeozoological studies). Pomerania Antiqua 5: 407–409.
- Marks L, 2016. Zmiany klimatu w holocenie. (Climate changes in the Holocene). *Przegląd Geologiczny* 64(1): 59–65.
- Michno A, 2013. Rozwój dolin w ujściowych odcinkach rzek na wyżynach lessowych w Polsce. (The development of mouth sections of valleys in loess uplands in Poland). IGiGP UJ, Kraków: 232pp.
- Nalepka D and Walanus A, 2003. Data processing in pollen analysis. *Acta Palaeobotanica* 43: 125–134.
- Nogaj-Chachaj J, Klimek K and Łanczont M, 2005. Pradziejowe osadnictwo wschodniej części Kotliny Sandomierskiej w aspekcie rozwoju dna doliny Sanu w okolicach Stubna. (Prehistorical settlement the eastern part of Sandomierz Basin in the aspect of development of San river valley in the Stubno environs). In: Kuraś M, ed., Archeologia Kotliny Sandomierskiej, Roczniki Muzeum Regionalnego w Stalowej Woli, 4: 57–76.
- Ostoja-Zagórski J, 1982. Przemiany osadnicze, demograficzne i gospodarcze w okresie halsztackim na Pomorzu. (Post-Lusatian economics structures. An attempt of reconstruction). Ossolineum, Wrocław: 219pp.
- Ostoja-Zagórski J, 1995. Postłużyckie struktury gospodarcze. Próba rekonstrukcji. (Settlement, demographic and economic changes in the Hallstatt Period in Pomerania). In: Węgrzynowicz T, Andrzejewska M, Andrzejewski J and Radziszewska E, eds., Kultura pomorska i kultura grobów kloszowych. Razem czy osobno, Warszawa: 37–42.
- Reimer PJ, Bard E, Bayliss A, Beck JW, Blackwell PG, Bronk Ramsey C, Buck CE, Cheng H, Edwards RL, Friedrich M, Grootes PM, Guilderson TP, Haflidason H, Hajdas I, Hatté C, Heaton TJ, Hoffmann DL, Hogg AG, Hughen KA, Kaiser KF, Kromer B, Manning SW, Niu M, Reimer RW, Richards DA, Scott EM, Southon JR, Staff RA, Turney CSM, and van der Plicht J, 2013.

IntCall3 and Marine13 radiocarbon age calibration curves 0– 50,000 years cal BP. *Radiocarbon* 55(4): 1869–1887, DOI 10.2458/azu js rc.55.16947.

- Starkel L, 2014. O niektórych prawidłowościach rozwoju rzeźby gór i ich przedpoli (na przykładzie wybranych gór Eurazji). (On some regularities in the evolution of relief of mountains and their forelands (exemplified by mountains of Eurasia)). Monografia, IGiPZ PAN, Wyd. Akademickie Sedno, Warszawa: 382pp.
- Stockmarr J, 1971. Tablets with spores used in absolute pollen analysis. *Pollen Spores* 13: 615–621.
- Szal M, Kupryjanowicz M and Wyczółkowski M, 2014. Late Holocene changes in vegetation of the Mrągowo Lakeland (NE Poland) as regristered in the pollen record from Lake Salęt. *Studia Quaternaria* 31(1): 51–60.
- Szumański A, 1986. Postglacjalna ewolucja i mechanizm transformacji dna doliny Sanu. (Postglacial evolution and mechanism of transformation of the San river valley floor). *Geologia* 12(1): 1–92.
- Twardy J, Kamiński J and Moszczyński J, 2004. Zapis gospodarczej i osadniczej działalności człowieka z okresu lateńskiego i rzymskiego w formach i osadach Polski środkowej. (Reflection of the economic and settlement human activity from La Tene and Roman period in the landforms and sediments of Central Poland). In:

Abłamowicz D, and Śnieszko Z, eds., Zmiany środowiska geograficznego w dobie gospodarki rolno-hodowlanej, studia z obszaru Polski, Muzeum Śląskie w Katowicach, Katowice: 197–221.

- Wacnik A, 2018. Młodoholoceńska transformacja roślinności dorzecza Wiszni i Sanu w świetle danych palinologicznych. (The upper Holocene transformation of vegetation in the Wisznia and San river basins on the basis of the palinological data). In: Czopek S, Trybała-Zawiślak K, Wojceszczuk N, Osaulczuk O, Bobak D, Gębica P, Jacyszyn P, Pasterkiewicz W, Pawliw D, Petehyrycz W, Połtowicz-Bobak M and Wacnik A, eds., Przemiany kulturowoosadnicze w dorzeczu rzeki Wiszni w epoce brązu i we wczesnej epoce żelaza w kontekście zmian prahistorycznej i wczesnohistorycznej ekumeny, Rzeszów: 71–103.
- Wacnik A, Goslar T and Czernik J, 2012. Vegetation changes caused by agricultural societies in the Great Mazurian Lake District. Acta Palaeobotanica 52 (1): 59–104.
- Walanus A, 2015. http://www.adamwalanus.pl/depthage.html.
- Wójcicki KJ and Marynowski L, 2012. The organic and mineral matter contents in deposits infilling floodplain basin: Holocene alluviation record from the Kłodnica and Osobłoga river valleys, southern Poland. *Geomorphology* 159–160: 15–29, DOI 10.1016/j.geomorph.2012.02.020.